# **Svamitva User manual**

#### Svamitva Users:

- 1. SOI hierarchy SoI admin, SoI State Admin(creates Drone Team user-id)
- 2. State Hierarchy MoPR admin( creates State user-id)

State Nodal Officer (Creates District user-id),

District Nodal Officer (creates Block and Tehsil user id)

Block Nodal Officer (Creates GP User-id)

**Tehsil Nodal Officer** 

#### Menus:

- 1. SOI Admin: Creates State User-ids
- 2. SOI State Nodal Officer:
  - a. State profile
  - b. CORS (work status)
  - c. District wise drone flying (status)
  - d. Drone Team Creation
  - e. Drone Team Management
  - f. District Team Allocation
  - g. Drone Flying Allocation
  - h. District Drone flying Status (Village level status of work)
- 3. Drone Team
  - a. Drone Flying Status
- 4. State Nodal Officer:
  - a. District User Creation
  - b. District Manage Users
  - c. Appraisal Plan for State
  - d. Upload PDF
  - e. Manage PDF
  - f. State Drone Teams Allotted Report ( Allocate team to Districts)
- 5. District Nodal Officer:
  - a. Block user creation
  - b. Block Level user Management
  - c. Tehsil User creation
  - d. Tehsil Level User Management
  - e. District Drone Teams Allotted Report
- 6. Tehsil Nodal officer:
  - a. Village Level drone Flying Status
  - b. Property Card Objection Status
- 7. Block Nodal Officer
  - a. GP user Creation
  - b. GP Manage Users
  - c. Approve GP Photo
- 8. GP User (under development)

- a. Village level Drone Flying Status
- b. Property Card Objection Status
- c. GP Photo Upload

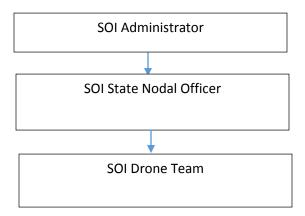
## 9. Scheduler

- a. Drone Flying Status
- b. Actual Drone Flying Schedule

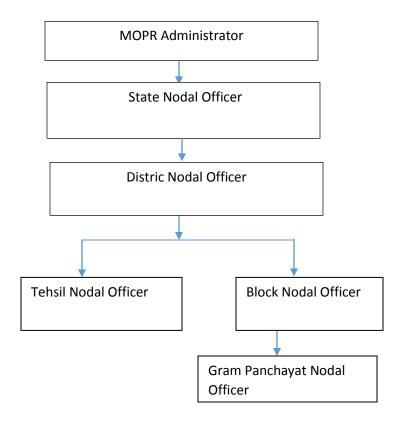
# 10. Reports

- a. Property Card Distributed
- b. Property Card Prepared
- c. Final Maps Generated
- d. Enquiry Process Generated
- e. Data Processing Completed
- f. Drone Survey Completed
- g. Chunna Marking Completed

# SOI Team hierarchy:

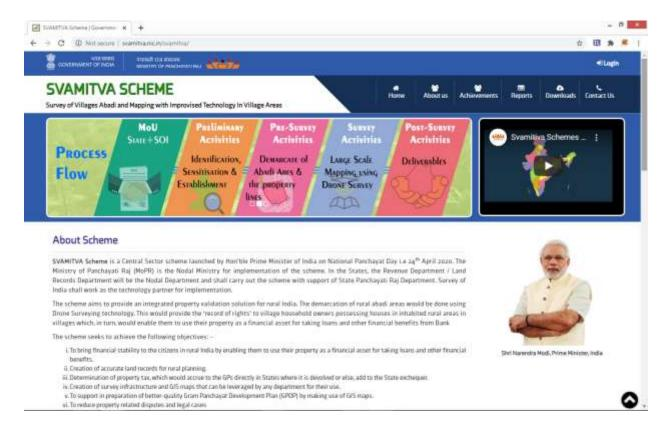


# MOPR Team hierarchy:

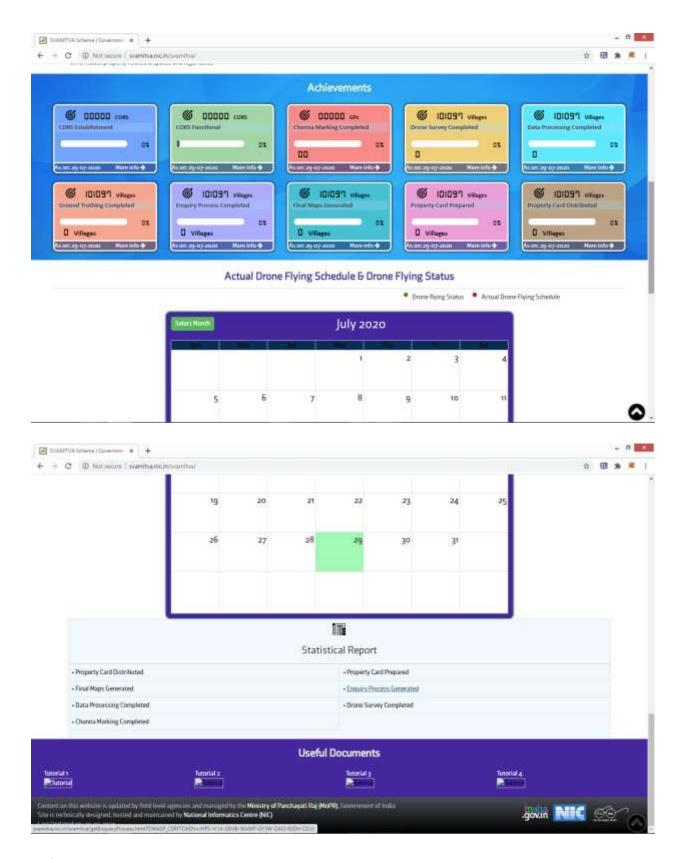


# **Snap Shots:**

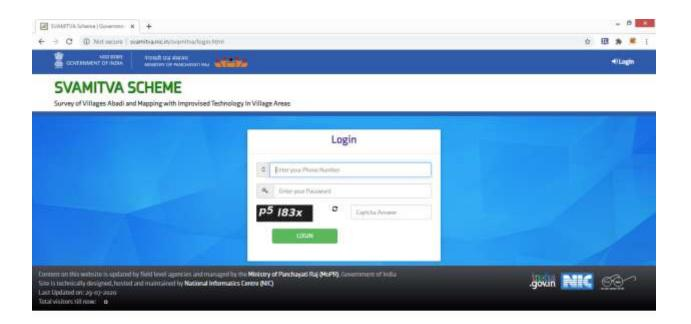
# Home Page:



# **Achivements:**

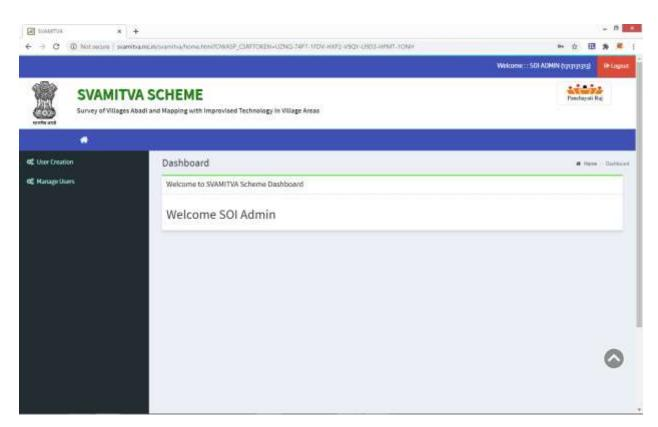


Login

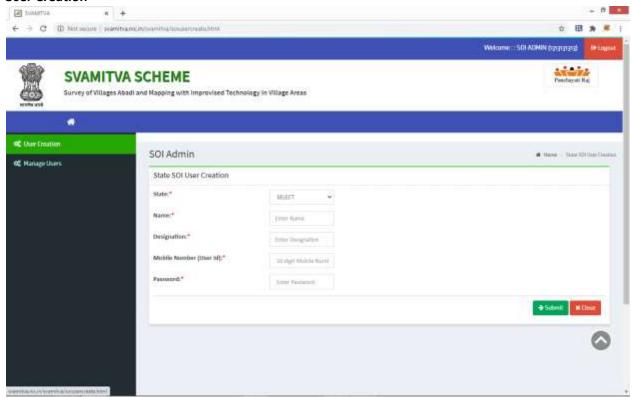




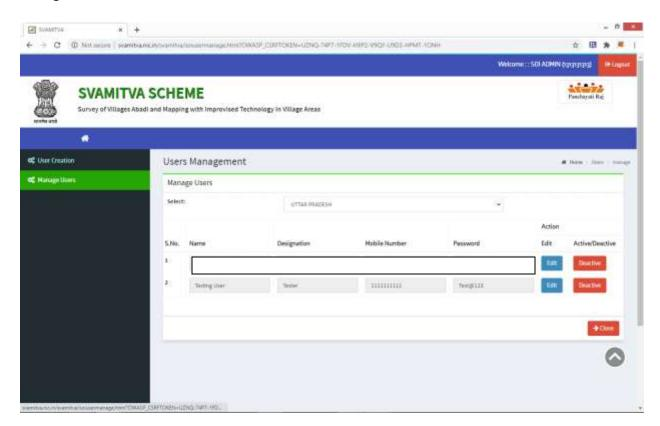
# **SOI Admin:**



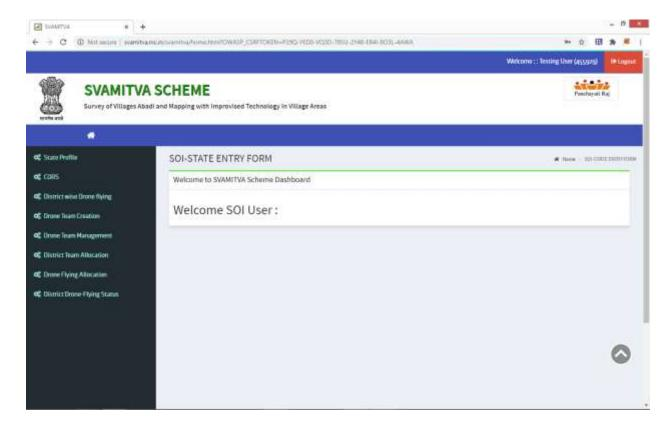
### **User Creation**



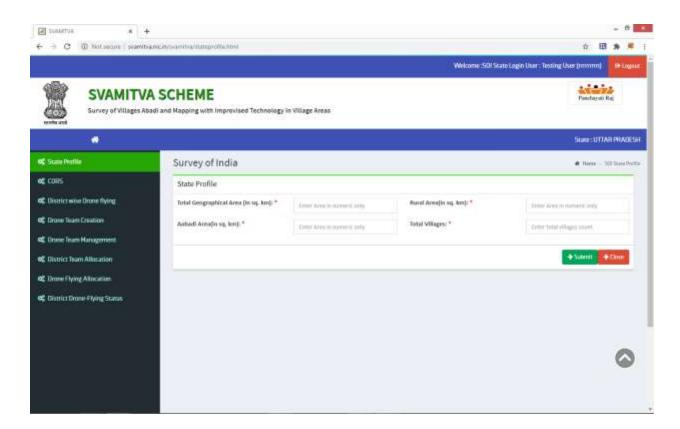
## Manage User



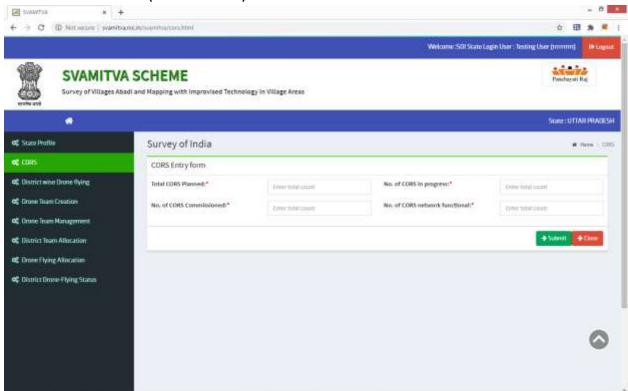
# **SOI State Login**



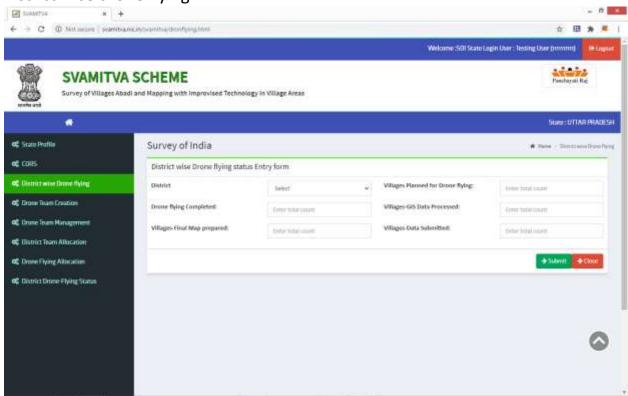
State profile



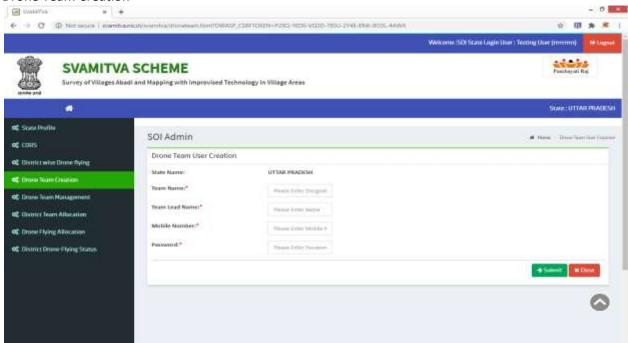
# CORS (work status)



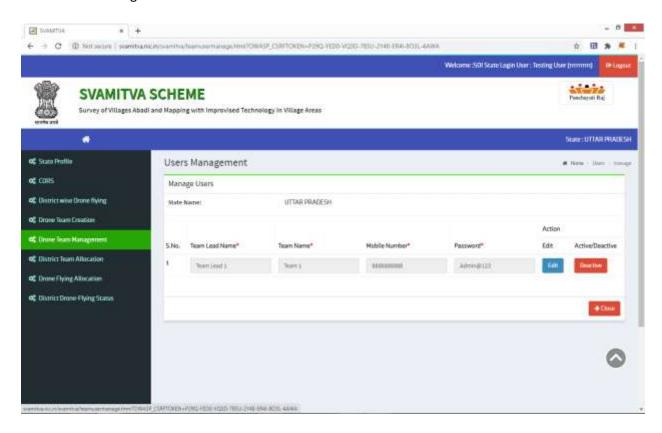
District wise drone flying



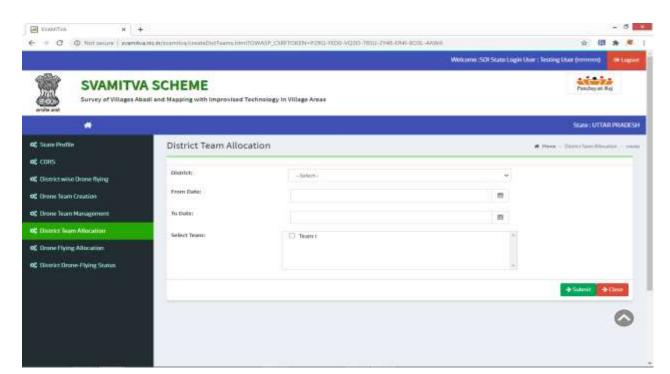
## **Drone Team Creation**



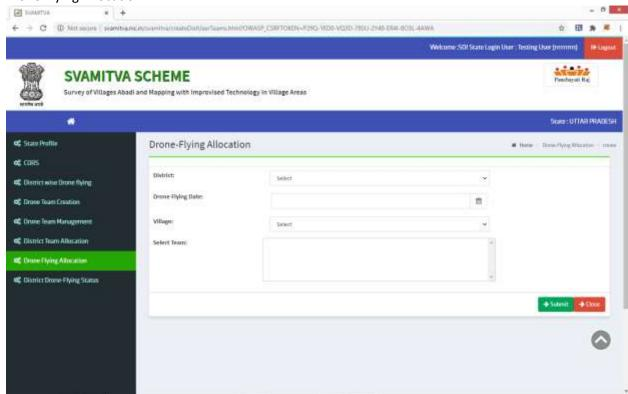
# **Drone Team Management**



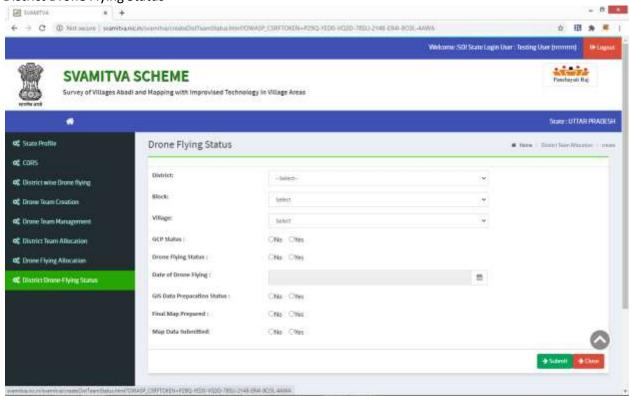
#### **District Team Allocation**



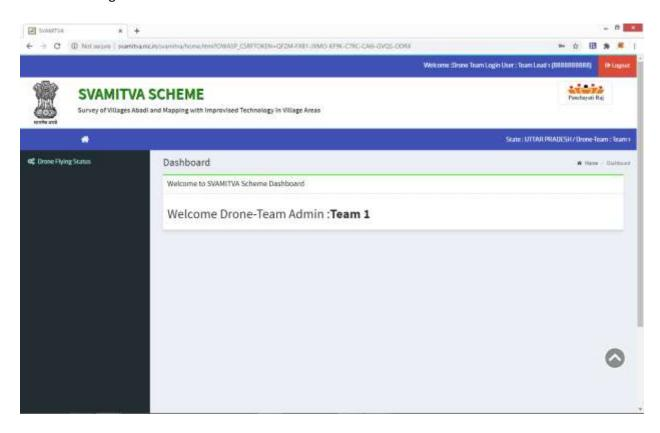
# **Drone Flying Allocation**



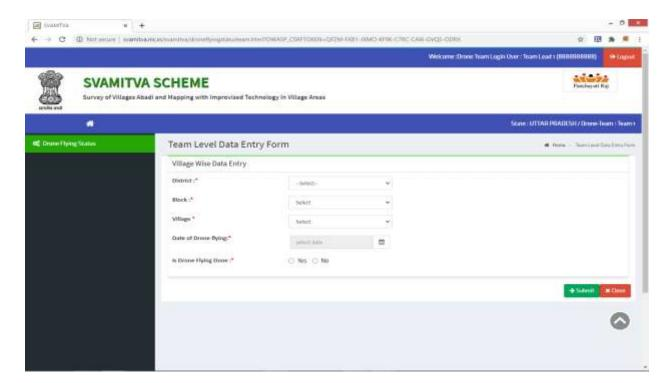
# **District Drone Flying Status**



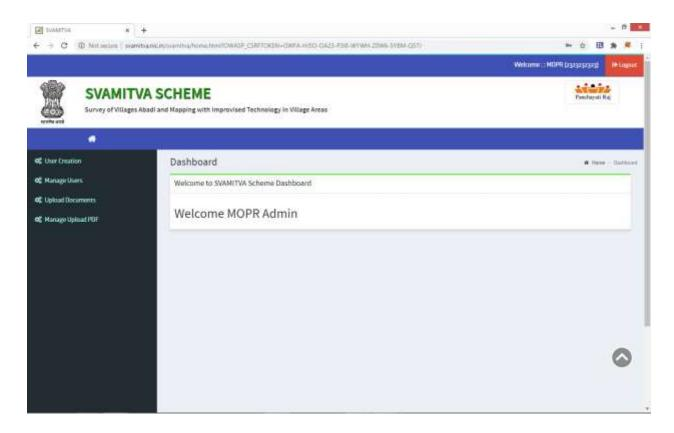
# **Drone Team Login**



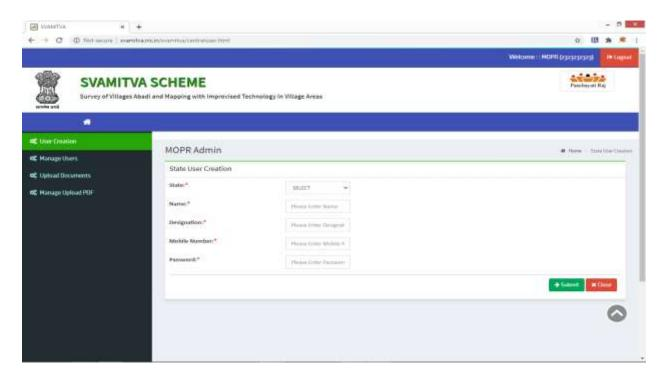
# **Drone Flying Status**



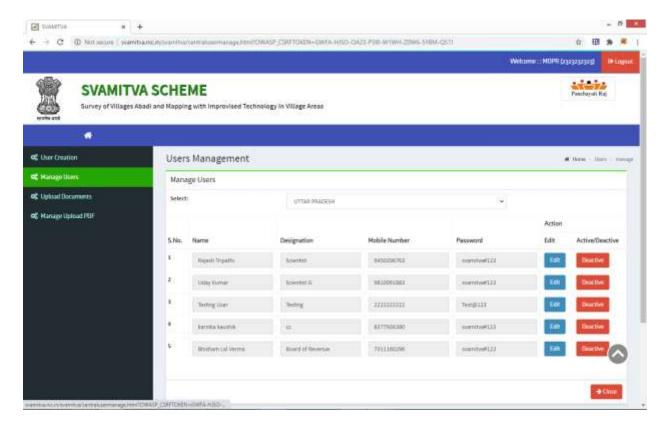
#### **MOPR State Administrator**



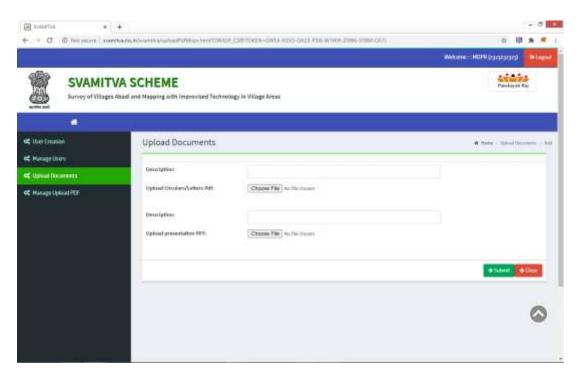
# **User Creation**



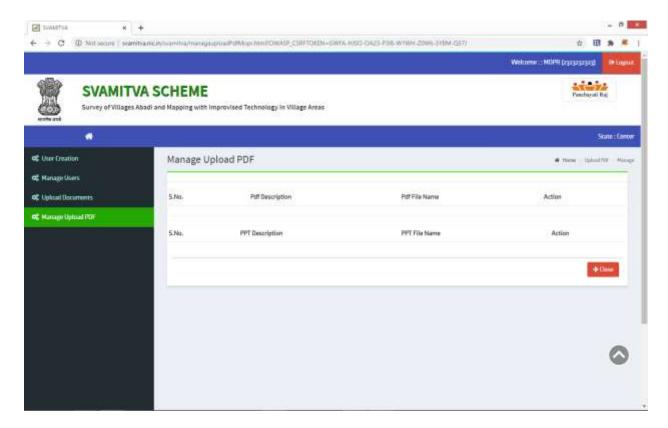
## **User Management**



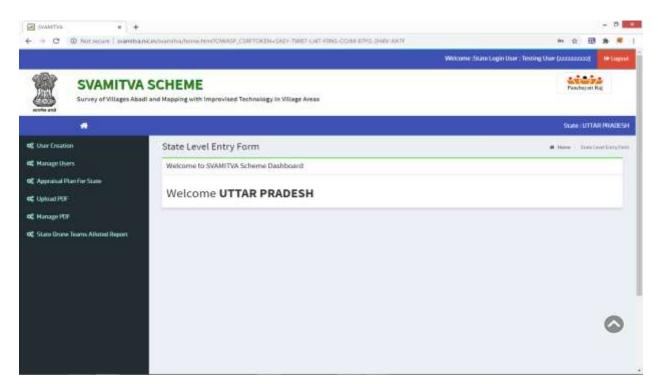
# **Upload Document**



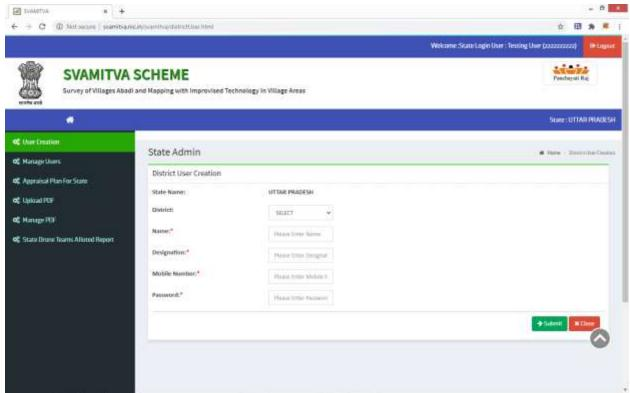
# Manage Upload PDF



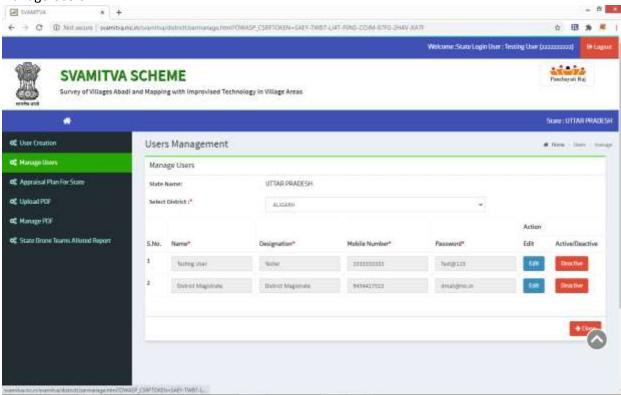
# **MOPR State Login**



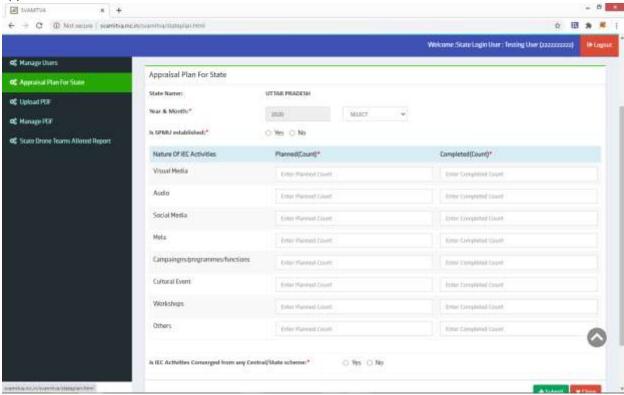
#### **User Creation**



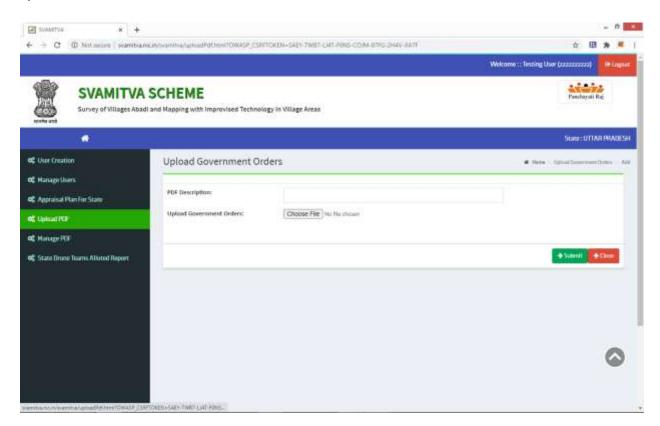
# Manage Users



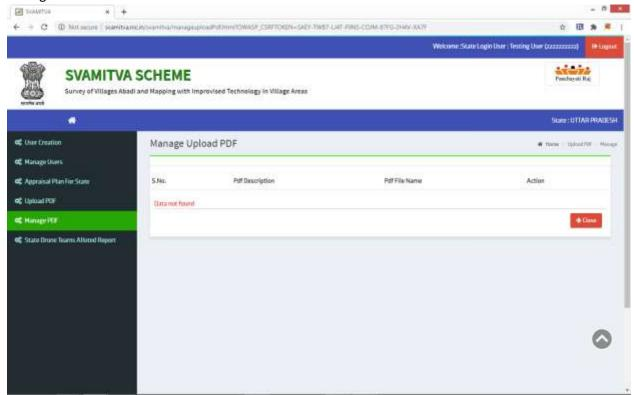
Appraisal Plan for State



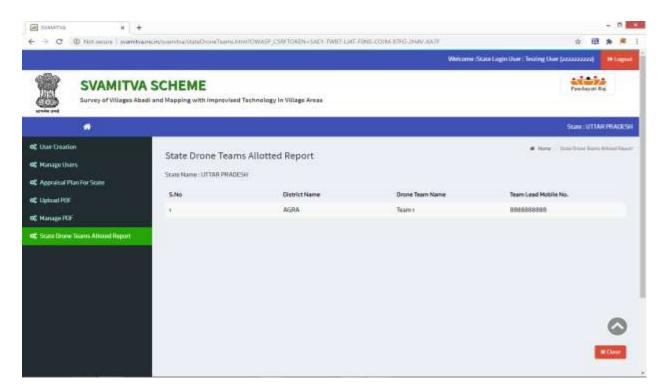
# **Upload PDF**



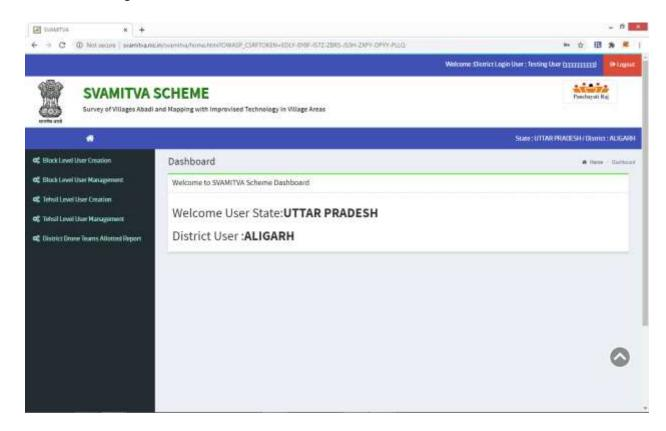
# Manage PDF



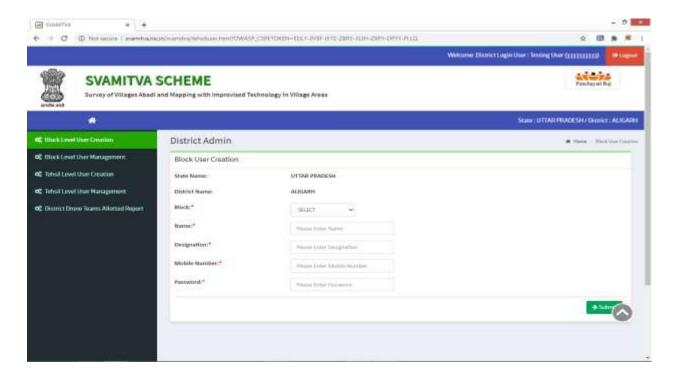
# State Drone Team Allotted Report



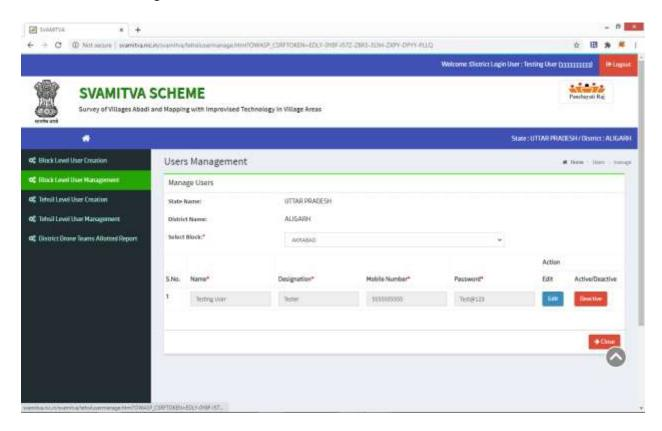
## **MOPR District Login**



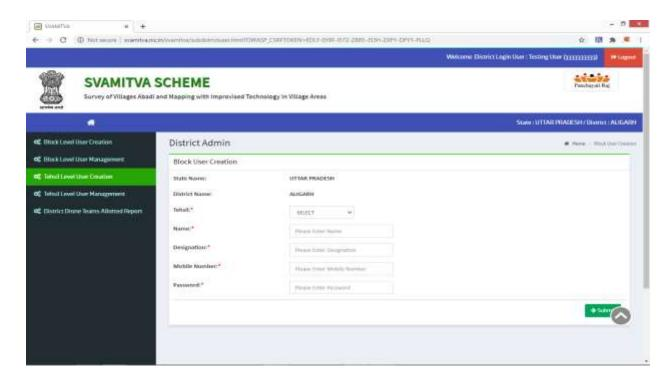
#### **Block Level User Creation**



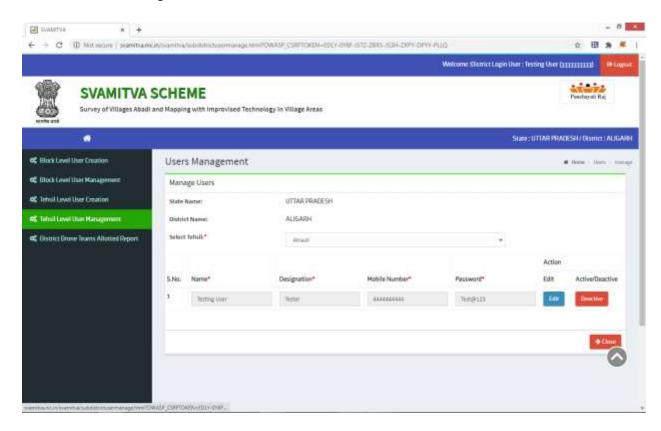
## **Block Level User Management**



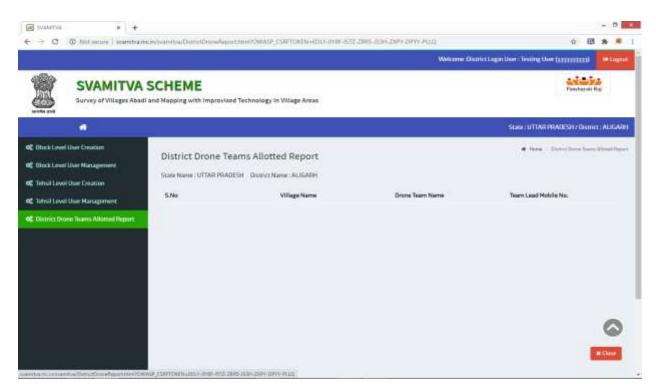
## **Tehsil Level User Creation**



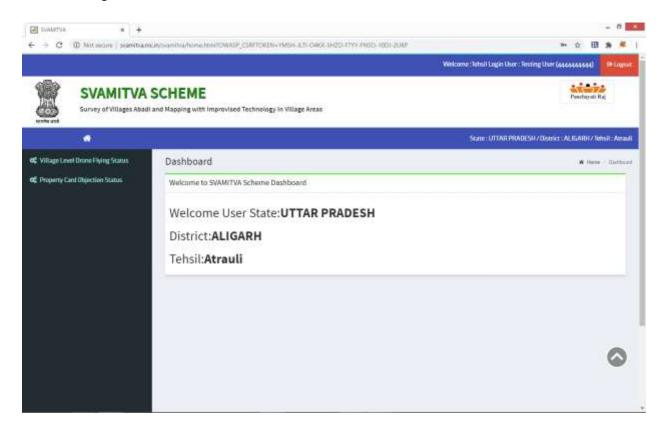
## Tehsil Level User Management



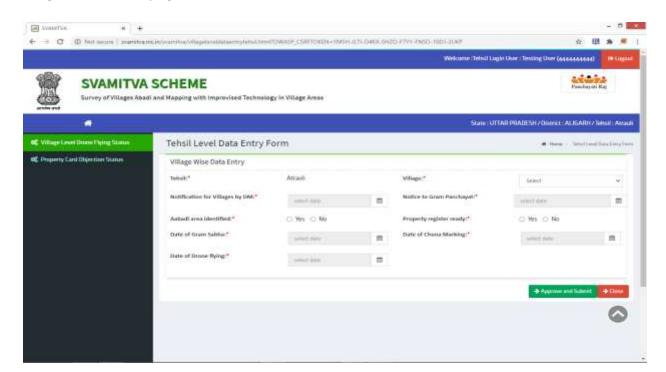
# District Drone Team Allotted Report



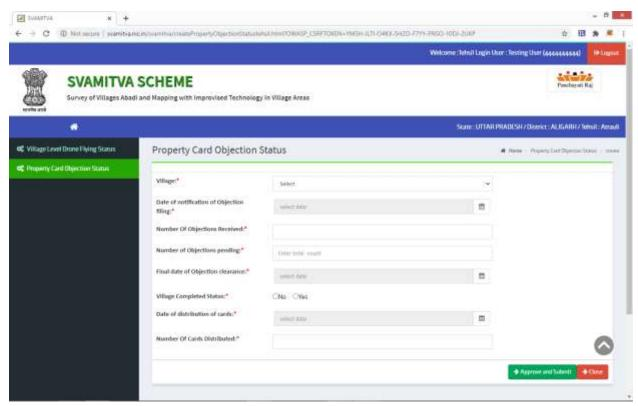
# Tehsil user Login



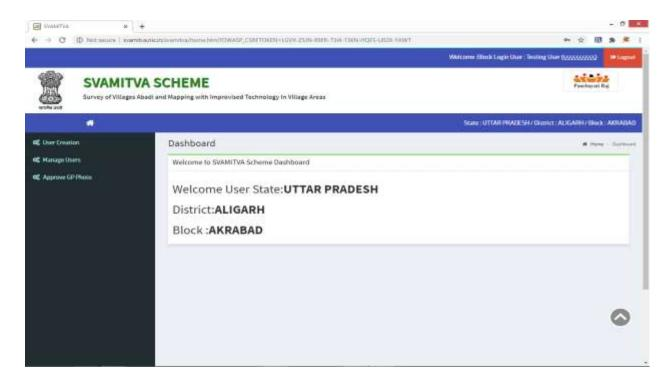
# Village Level Drone Flying Status



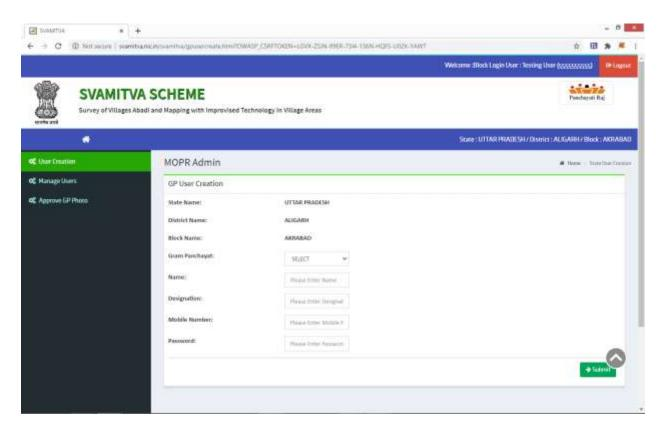
# **Property Card Objection Status**



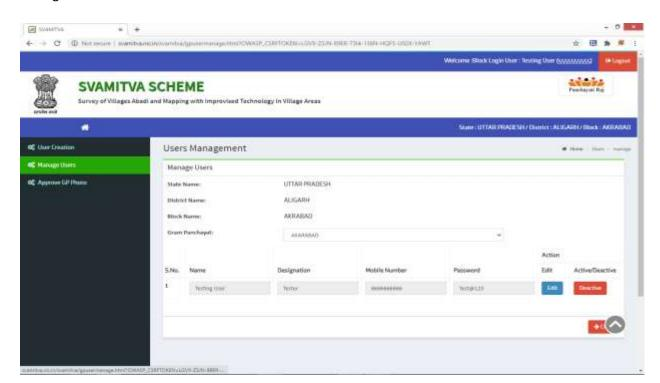
## Block User Login



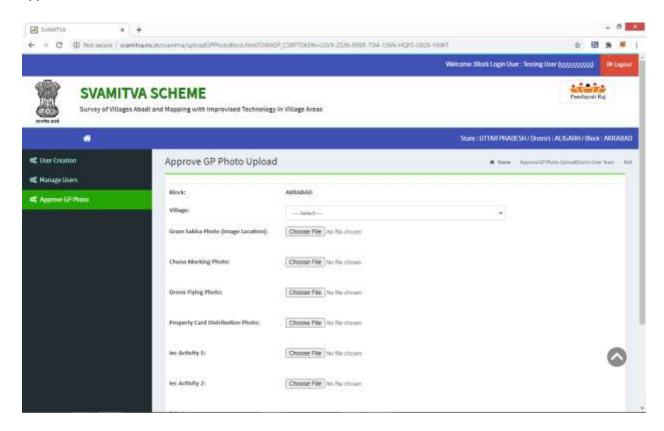
#### **User Creation**



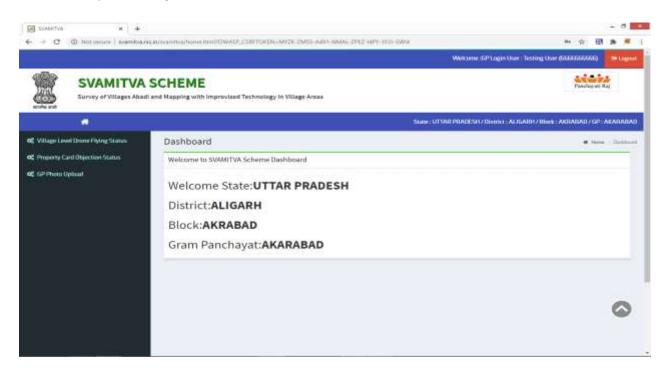
# Manage User



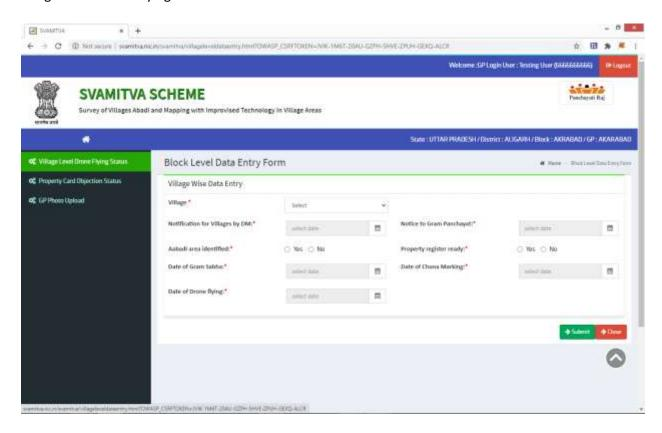
# Approve GP Photo



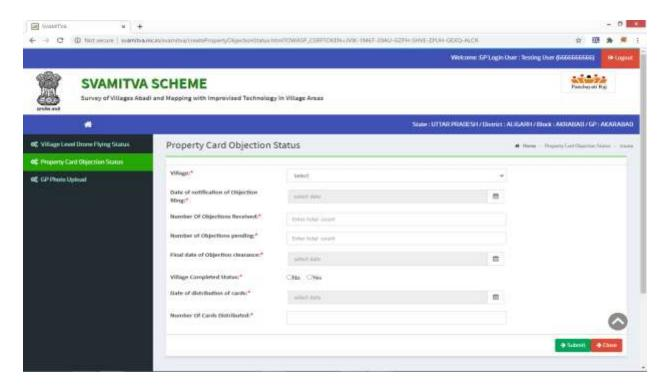
# Gram Panchayat User Login



# Village Level Drone Flying



# **Property Card Objection**



# **GP Photo Upload**

